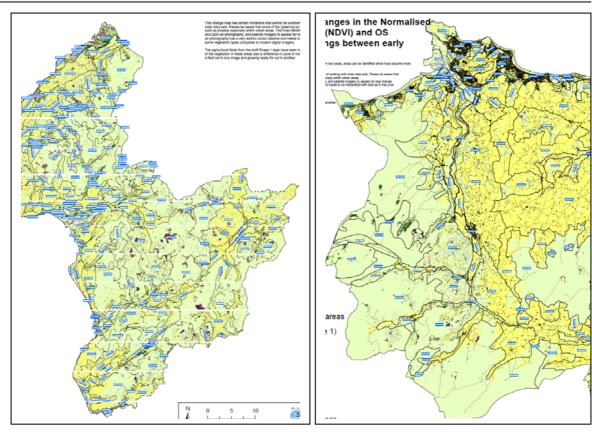
# INTERPRETATION OF LANDMAP VISUAL & SENSORY CHANGE DETECTION PACKS: SNOWDONIA NATIONAL PARK



Final Report

for

**Natural Resources Wales** 

February 2014

Email: sw@whiteconsultants.co.uk Web: www.whiteconsultants.co.uk

Tel: 029 2043 7841



### **CONTENTS**

1.	Introduction	. 2
2.	Potential changes in the study area	. 3

## **Appendix**

LANDMAP visual and sensory data change detection sheets

#### 1. Introduction

- 1.1. Natural Resources Wales commissioned White Consultants in August 2013 to undertake the interpretation of LANDMAP Visual & Sensory aspect change detection packs for Powys and North Wales excluding the Isle of Anglesey. This study is for the Snowdonia National Park in Snowdonia National Park and Gwynedd. It is intended to provide the desk study evidence base to understand where changes may have occurred since the original LANDMAP assessments.
- 1.2. The tasks set out in the brief are as follows:

#### Stage 1

- Desk study of the Change Detection Pack data using techniques derived from the pilot study and the technical report guidance provided.
- Identification of areas of significant landscape change.
- Preparation of a tabulated excel table filling in columns 1-4 and 8.
- Map extracts to show potential boundary changes if appropriate for clarity

#### Stage 2a

- Review change questionnaire responses from local authorities provided by NRW.
- Preparation of a tabulated excel table filling in column 5 and amending 8 as necessary.

#### Stage 2b

- Review changes from other resources provided by NRW.
- Preparation of a tabulated excel table filling in column 6 and amending 8 as necessary.

Stage 2- report and check for Consistency report changes

- Checking if any changes have already been implemented in Consistency report changes on latest LANDMAP dataset
- Prepare a short summary report of key changes and influences for each authority.
- 1.3. The Change Detection Pack data provided includes the following:
  - OS maps
  - Existing Visual and Sensory layer
  - Aerial photographs dated 2001 and 2010.
  - Phase 1 Habitat Survey 2008/9
  - Tranquillity Map of Wales
  - Normalised Difference Vegetation Index [NDVI]
  - Mastermap road and building change maps
  - Segment Density/Complexity Maps [SD]
  - Seasonal change derived from Phase 1 mapping
  - Mega Change Map incorporating key changes in a single map (based on simplified NDVI and Mastermap)

The information is in hard copy form and in GIS.

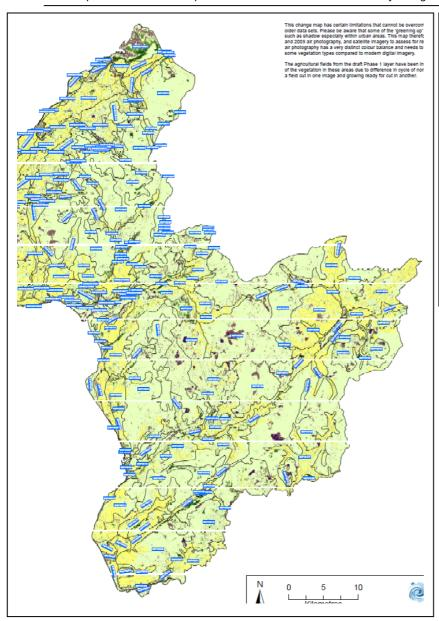
- 1.4. Other GIS data has been obtained including broadleaf planting from NRW which have proved invaluable in places.
- 1.5. Simon White has liaised with the client and Environment Systems on the data and inputs from various local planning authorities. The method has been derived from the guidance and from previous monitoring experience in South Wales.
- 1.6. The most useful data used in the study have been the Mastermap road and built form change, NDVI, the Mega change map (see Figure) and 2001 and 2009/2010 aerial photographs. This has allowed assessment at a broad and detailed level with small scale changes to be identified in places.
- 1.7. The most detailed data are the aerial photos which have been used to verify indications of change in other data. The 2001 and 2010 photos are the most useful to identify and verify significant change but they have a very different colour balance and degree of contrast, and were flown at different times of year. This makes identification of change more difficult.
- 1.8. The input of Local Authority staff has been found to be very useful, especially to identify changes which would not necessarily be able to be detected remotely.
- 1.9. The purpose of the study is not to refine/improve the current Collector text or aspect area GIS boundaries. It is only to monitor and note potential change. This can then be verified in the field. There are limitations to this desk based stage. It is possible that some noted changes may not be perceptible, eg young broadleaf planting in conifer plantations or rhododendron removal, and some may not be regarded as significant at the Level 3 scale of the assessment/aspect area. Other changes may affect a wider area than noted at the desk study. Some changes may not be perceptible at the desk study level but are apparent on site. An example could be single wind turbines or wireless masts. Therefore, the site survey element of the study is essential, particularly for the visual and sensory aspect, where perception and changes at key points for public access can be very important.
- 1.10. The tabulated list of potential changes drawn from the analysis for each relevant aspect area is set out in the Appendix and is available as a separate excel table.
- 1.11. The issues that have arisen from the study of this specific area are discussed in Section 2.0.

# 2. Potential changes in the study area

- 2.1. Within the study area the key changes appear to be:
  - Felling and broadleaf plantings which may change the character of the extensive conifer forest plantations.
  - Removal and eradication of rhododendrons around areas such as the Mawddach estuary and Beddgelert/Nant Gwynant
  - Management plan agreements on uplands eg Migneint which may change the character over time
  - Expansion of quarry- Penrhyn.
  - Expansion of caravan parks/leisure facilities in places.
  - Recreational pressure on coastal dunes eg Llandanwg dunes and lagoon

These are illustrated by maps and aerial photos on the following pages.

white consultants 3 v2/February 2014

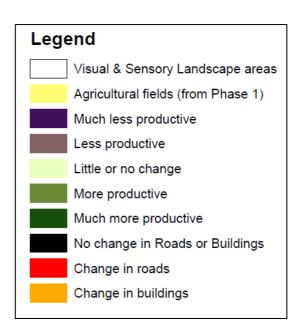




Snowdonia National Park in Conwy

Snowdonia National Park in Gwynedd

# Mega change maps



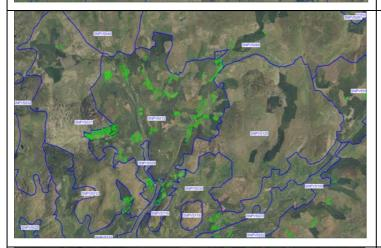
white consultants 4 v2/February 2014

### Aerial view of change

#### Potential/actual change

#### SNPVS012

Felling and broadleaf planting (green bordered areas) in conifer plantation type-central/north



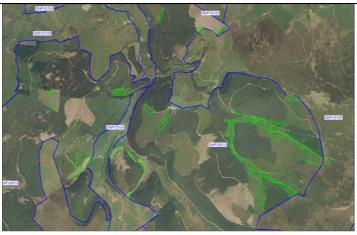
#### SNPVS012

Felling and broadleaf planting (green bordered areas) in conifer plantation type-central/south



#### SNPVS012

Felling and broadleaf planting (green bordered areas) in conifer plantation type- east-Conwy



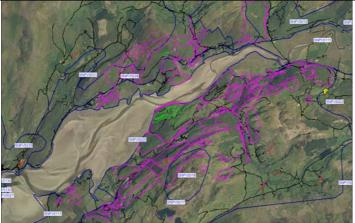
#### SNPVS012

Felling and broadleaf planting (green bordered areas) in conifer plantation type- east



#### SNPVS012

Felling and broadleaf planting (green bordered areas) in conifer plantation type- south



#### SNPVS017

Removal and eradication of rhododendrons around the Mawddach estuary (areas of removal programme defined by purple lines)



#### SNPVS059

Caravan park- 2001 (before)



#### SNPVS059

Caravan park extension and intensification plus development to south- 2010 (after)



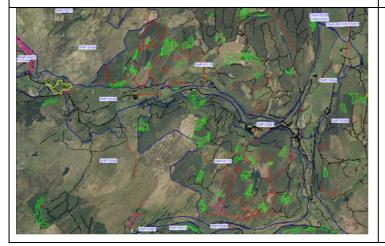
#### SNPVS073

Felling and broadleaf planting (green bordered areas) in Abergwyngregyn



#### SNPVS087

Management scheme underway (RTE- Rhaglen Tir Eryri) in Migneint (yellow bordered areas)



#### SNPVS110

Felling and broadleaf planting (green bordered areas) in forest plantation type- Conwy

## **APPENDIX**

# LANDMAP VISUAL AND SENSORY DATA CHANGE DETECTION SHEETS: SNOWDONIA NATIONAL PARK

#### CONWY

Aspect area		Change- indicated	by:				Stage 2c	
UID	Name	OS data, aerial photos and roads and buildings	Complexity maps (segment density) and NVDI	Phase 1 and seasonal change	LPA workshop/ questionnaire	Other resources	Field- work	Recommended LANDMAP amendment- GIS or survey or both
SNPVS012	Conifer plantation	Aerial- felling evident	NVDI-felling indicated			NRW- broadleaf planting plans		Survey- possibly amendments to description to mention felling of compartments and some broadleaf planting
SNPVS048	Snowdon Uplands	Aerial- felling evident	NVDI-felling indicated			NRW- broadleaf planting plans		Survey- possibly minor amendments to description to mention broadleaf planting in conifer blocks
SNPVS072	Carneddau Uplands		Segment density- significantly less complex					Survey- site survey to ascertain possible changes to vegetation cover but not apparent from aerial photoscould be seasonal change
SNPVS087	Migneint	Aerial- felling evident	NVDI-felling indicated; Segment density- less complex		Management scheme underway (RTE- Rhaglen Tir Eryri)	NRW- broadleaf planting plans		Survey- possibly minor amendments to description to mention broadleaf planting in conifer blocks and management related to RTE management scheme. Site survey to ascertain possible changes to vegetation cover but not apparent from aerial photos- could be seasonal change.
SNPVS110	Forest Plantation	Aerial- felling evident	NVDI-felling indicated			NRW- broadleaf planting plans		Survey- possibly amendments to description to mention felling of compartments and some broadleaf planting

white consultants v1/February 2014

#### **GWYNEDD**

Aspect area	a	Change- indicated b	oy:				Stage 2c	
UID	Name	OS data, aerial photos and roads and buildings	Complexity maps (segment density) and NVDI	Phase 1 and seasonal change	LPA workshop/ questionnaire	Other resources	Field- work	Recommended LANDMAP amendment- GIS or survey or both
SNPVS003	Tywyn				Anglesey and Snowdonia seascape assessment-tall buildings in Twywn visible across coastal plain			Survey- consider adding taller buildings to description of town and management recommendations
SNPVS010	Penrhyn quarry	Aerial- extension evident	NDVI- extension to south evident					GIS- amend boundary
SNPVS012	Conifer plantation				Rhododendron present in plantation east of Penrhyndeu- draeth and north of Mawddach estuary	NRW- broadleaf planting plan indicates some broadleaf planting applies to several areas of the type centrally, south and to the east		Survey- possible description character change from conifer plantation to mixed woodland (although conifers are still dominant), presence of rhododendron and management recommendation changes
SNPVS016	Llwyngwril coast				Anglesey and Snowdonia seascape assessment- new sea defences			Survey- consider adding sea defences to description and potential management considerations
SNPVS017	Daran				Rhododendron eradication programme in woodland well underway			Survey- possible description character changes to include rhododendron in woodland in places and management recommendation changes

white consultants 1 v2/February 2014

Aspect are	a	Change- indicated	by:				Stage 2c	Recommended LANDMAP amendment- GIS or survey or both
UID	Name	OS data, aerial photos and roads and buildings	Complexity maps (segment density) and NVDI	Phase 1 and seasonal change	LPA workshop/ questionnaire	Other resources	Field- work	
SNPVS018	Cadair Idris uplands				Rhododendron present in northern outlier			Survey- possible description character changes to include rhododendron in places and management recommendation changes
SNPVS028	Llechfraith				Rhododendron present in woodland			Survey- possible description character changes to include rhododendron in woodland in places and management recommendation changes
SNPVS029	Llanelltyd/ Ganllwydd				Rhododendron present in woodland and along Mawddach river corridor north of Llanelltyd			Survey- possible description character changes to include rhododendron in woodland in places and management recommendation changes
SNPVS031	Rhinogs- upland	Aerial- felling evident	NDVI-felling indicated			NRW- broadleaf planting plan indicates some broadleaf planting in central part of area replacing some conifers		Survey- possible description character changes to indicate reduction in conifers and some replanting in the central part of the area and management recommendation changes
SNPVS037	Morfa Mawr				Anglesey and Snowdonia seascape assessment- degradation of dunes through recreational			Survey- consider amending description and management guidelines to take account of degradation of dunes through recreational use/pressure eg Llandanwg dunes and lagoon

white consultants 2 v2/February 2014

	ı	1	1	1		1		
					use/pressure			
					eg Llandanwg			
					dunes and			
					lagoon			
Aspect area	3	Change- indicated by	y:				Stage 2c	
UID	Name	OS data, aerial photos and roads and buildings	Complexity maps (segment density) and NVDI	Phase 1 and seasonal change	LPA workshop/ questionnaire	Other resources	Field- work	Recommended LANDMAP amendment- GIS or survey or both
SNPVS040	Bronaber	Aerial- felling evident	NDVI-felling indicated			NRW- broadleaf planting plan indicates some very limited broadleaf planting in western part		Survey- possible description character changes to indicate reduction in conifers and replanting in the central part of the area and management recommendation changes
SNPVS042	Gelliliydan				Rhododendron present in woodland			Survey- possible description character changes to include rhododendron in woodland in places and management recommendation changes
SNPVS043	Afon Cynfal valley				Rhododendron present in woodland			Survey- possible description character changes to include rhododendron in woodland in places and management recommendation changes
SNPVS046	Llan Ffestiniog				Rhododendron eradication programme in woodland underway			Survey- possible description character changes to include rhododendron in woodland in places and management recommendation changes
SNPVS048	Snowdon Uplands				Rhododendron eradication programme in woodland underway			Survey- possible description character changes to include rhododendron in woodland in places and rhododendron eradication underway and management recommendation changes
SNPVS051	Nant Mor				Rhododendron			Survey- possible description

white consultants 3 v2/February 2014

					present in woodland			character changes to include rhododendron in woodland in places
								and management recommendation changes
Aspect area	3	Change- indicated by	y:				Stage 2c	
UID	Name	OS data, aerial photos and roads and buildings	Complexity maps (segment density) and NVDI	Phase 1 and seasonal change	LPA workshop/ questionnaire	Other resources	Field- work	Recommended LANDMAP amendment- GIS or survey or both
SNPVS055	Moel Hebog				Rhododendron present in woodland			Survey- possible description character changes to include rhododendron in woodland in places and management recommendation changes
SNPVS059	Betws Garmon	Aerial- expansion and intensification of caravan park with hardstandings and other development nearby apparent	NDVI- development evident					Survey- consider adding caravan park to description and consideration in management guidelines
SNPVS065	Nant Gwynant				Rhododendron present in woodland			Survey- possible description character changes to include rhododendron in woodland in places and management recommendation changes
SNPVS072	Carneddau Uplands		Segment density- indicates significantly less complex					Survey- check on site for changes in vegetation cover on uplands possibly due to grazing regimes and amend description and/or management recommendations as necessary
SNPVS073	Abergwyn- gregyn	Aerial- felling evident	NVDI-felling indicated		Rhododendron eradication programme in woodland underway	NRW- broadleaf planting plan indicates planting to south east in particular		Survey- possible description character changes from conifer plantation to mixed woodland, plus rhododendron eradication in broadleaf woodland and management recommendation changes
SNPVS <mark>087</mark>	North east	Aerial- extension of	NDVI- extension					GIS- amend boundary. Note same

white consultants 4 v2/February 2014

	Snowdonia	Penrhyn quarry evident	of quarry to south evident					UID as Migneint -one must be changed
Aspect area	a	Change- indicated b	y:				Stage 2c	J
UID	Name	OS data, aerial photos and roads and buildings	Complexity maps (segment density) and NVDI	Phase 1 and seasonal change	LPA workshop/ questionnaire	Other resources	Field- work	Recommended LANDMAP amendment- GIS or survey or both
SNPVS <mark>087</mark>	Migneint		Segment density- indicates less complex			NRW- broadleaf planting plan indicates some broadleaf planting		Survey- possible description character changes to mixed woodland (although conifers are still dominant) and management recommendation changes. Also check on site for changes in vegetation cover on uplands possibly due to grazing regimes and amend description and/or management recommendations as necessary. Note same UID as North East Snowdonia-one must be changed.
SNPVS088	Lleyn Celyn		NDVI-felling indicated			NRW- broadleaf planting plan indicates some broadleaf planting on northern shore		Survey- possible description character changes to indicate reduction in conifers and replanting on northern shore of lake and management recommendation changes
SNPVS092	Bethel	Aerial- establishing broadleaf woodland evident on previous conifer plantation	NDVI-growth indicated			NRW- broadleaf planting plan indicates some broadleaf planting on felled are on north western boundary		Survey- possible description character changes to indicate reduction in conifers and replanting in the north western part of the area and management recommendation changes
SNPVS095	Rhyd-uchaf	Aerial- felling evident	NDVI-felling indicated			NRW- broadleaf planting plan indicates some		Survey- possible description character changes to indicate reduction in conifers and replanting in the south western part of the

white consultants 5 v2/February 2014

Aspect area	a Name	Change- indicated to OS data, aerial photos and roads and buildings	Complexity maps (segment density) and NVDI	Phase 1 and seasonal change	LPA workshop/ questionnaire	broadleaf planting in south western part of area replacing some conifers  Other resources	Stage 2c Field- work	area and management recommendation changes  Recommended LANDMAP amendment-GIS or survey or both
SNPVS096	Arenig Uplands	Aerial- felling evident	NDVI-felling indicated; Segment density- indicates significantly less complex			NRW- broadleaf planting plan indicates some broadleaf planting in centre of area replacing conifers		Survey- description character changes to indicate reduction in conifers and replanting in the centre of the area and management recommendation changes in relation to conifer plantations. Also check on site for changes in herb layer vegetation cover on uplands possibly due to grazing regimes and amend description and/or management recommendations as necessary
SNPVS105	Bwlch-y- Groes uplands	Aerial- felling evident	NDVI-felling indicated. Segment density-indicates significantly less complex			NRW- broadleaf planting plan indicates some broadleaf planting in central part of area replacing some conifers		Survey- possible description character changes to indicate reduction in conifers to the south and limited replanting in the western part of the area and management recommendation changes. check on site for changes in vegetation cover on uplands possibly due to grazing regimes and amend description and/or management recommendations as necessary
SNPVS107	Dinas Mawddwy				Rhododendron present in woodland around Llanmawddwy			Survey- possible description character changes to include rhododendron in woodland in places and management recommendation changes

white consultants 6 v2/February 2014

Aspect are	a	Change- indicated by	y:	Stage 2c				
UID	Name	OS data, aerial photos and roads and buildings	Complexity maps (segment density) and NVDI	Phase 1 and seasonal change	LPA workshop/ questionnaire	Other resources	Field- work	Recommended LANDMAP amendment- GIS or survey or both
SNPVS111	Mawddach valley				Rhododendron present in woodland			Survey- possible description character changes to include rhododendron in woodland in places and management recommendation changes
SNPVS116	no name				Rhododendron present ion lower slopes			Survey- possible description character changes to include rhododendron in woodland in places and management recommendation changes
SNPVS117	Gelliliydan Hills				Rhododendron present in woodland			Survey- possible description character changes to include rhododendron in woodland in places and management recommendation changes

white consultants 7 v2/February 2014